

Ecological site R087AY007TX Deep Sand

Last updated: 9/21/2023 Accessed: 05/18/2024

General information

Provisional. A provisional ecological site description has undergone quality control and quality assurance review. It contains a working state and transition model and enough information to identify the ecological site.

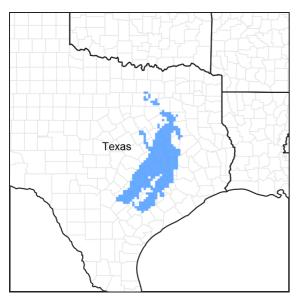


Figure 1. Mapped extent

Areas shown in blue indicate the maximum mapped extent of this ecological site. Other ecological sites likely occur within the highlighted areas. It is also possible for this ecological site to occur outside of highlighted areas if detailed soil survey has not been completed or recently updated.

MLRA notes

Major Land Resource Area (MLRA): 087A-Texas Claypan Area, Southern Part

This area is entirely in south-central Texas. It makes up about 10,535 square miles (27,295 square kilometers). The towns of Bastrop, Bryan, Centerville, College Station, Ennis, Fairfield, Franklin, Giddings, Gonzales, Groesbeck, La Grange, Madisonville, and Rockdale are in this MLRA. Interstate 45 crosses the northern part of the area, and Interstate 10 crosses the southern part. A number of State Parks are located throughout this area. The parks are commonly associated with reservoirs.

Classification relationships

USDA-Natural Resources Conservation Service, 2006. -Major Land Resource Area (MLRA) 87A

Ecological site concept

The site is characterized by very deep soils with a sand layer that extends at least 40 inches into the subsoil before any noticeable clay accumulations. This causes the site to be droughty, but more productive than the Very Deep Sand ecological site.

Associated sites

| R087AY004TX | Deep Redland Deep Redland |
|-------------|-------------------------------------|
| R087AY006TX | Sandy Sandy |
| R087AY008TX | Very Deep Sand Very Deep Sand |

Similar sites

| R087AY006TX | Sandy Sandy |
|-------------|-------------------------------------|
| R087AY008TX | Very Deep Sand Very Deep Sand |
| R087BY005TX | Deep Sand Different MLRA. |

Table 1. Dominant plant species

| Tree | (1) Quercus incana (2) Quercus marilandica |
|------------|--|
| Shrub | (1) llex vomitoria (2) Callicarpa americana |
| Herbaceous | (1) Schizachyrium scoparium(2) Sorghastrum nutans |

Physiographic features

This site occupies gently sloping to sloping ridges. The slope ranges from 0 to 15 percent, but is typically 1 to 8 percent.

| Landforms | (1) Plains > Ridge |
|--------------------|------------------------------------|
| Runoff class | Negligible to very low |
| Flooding frequency | None |
| Ponding frequency | None |
| Elevation | 61–229 m |
| Slope | 1–8% |
| Aspect | Aspect is not a significant factor |

Table 2. Representative physiographic features

Table 3. Representative physiographic features (actual ranges)

| Runoff class | Not specified |
|--------------------|---------------|
| Flooding frequency | Not specified |
| Ponding frequency | Not specified |
| Elevation | Not specified |
| Slope | 0–15% |

Climatic features

The climate for MLRA 87A is humid subtropical and is characterized by hot summers, especially in July and August,

and relatively mild winters. The summer months have little variation in day-to-day weather except for occasional thunderstorms that dissipate the afternoon heat. The moderate temperatures in spring and fall are characterized by long periods of mild days and cool nights. The average annual precipitation in this area is 41 inches. Most of the rainfall occurs in spring and fall. The freeze-free period averages about 276 days and the frost-free period 241 days.

Table 4. Representative climatic features

| Frost-free period (average) | 241 days |
|-------------------------------|----------|
| Freeze-free period (average) | 276 days |
| Precipitation total (average) | 1,041 mm |

Climate stations used

- (1) COLLEGE STN [USW00003904], College Station, TX
- (2) BELLVILLE 6NNE [USC00410655], Bellville, TX
- (3) LA GRANGE [USC00414903], La Grange, TX
- (4) MADISONVILLE [USC00415477], Madisonville, TX
- (5) SMITHVILLE [USC00418415], Smithville, TX
- (6) CROCKETT [USC00412114], Crockett, TX
- (7) FAIRFIELD 3W [USC00413047], Fairfield, TX
- (8) GONZALES 1N [USC00413622], Gonzales, TX
- (9) SOMERVILLE DAM [USC00418446], Somerville, TX
- (10) BARDWELL DAM [USC00410518], Ennis, TX
- (11) ELGIN [USC00412820], Elgin, TX
- (12) FRANKLIN [USC00413321], Franklin, TX

Influencing water features

A stream does not influence the plant community of this site.

Wetland description

Wetlands are not associated with this site.

Soil features

The soils of this site are very deep, rapidly permeable, neutral to slightly acid fine sands. Most are classified as grossarenic, meaning the sand continues to a depth of 40 inches until a noticable amount of clay increases in the subsoil. Moisture enters the soil rapidly, and quickly passes through and out of the root zone. Moisture holding capacity and inherent fertility is low. Water erosion is generally not a hazard but the site is susceptible to wind erosion when the soil is exposed. The site is subject to erosion where adequate herbaceous cover is not maintained and on heavy use areas such as roads and livestock trails. Soils correlated to this site include: Arenosa, Catilla, Desan, Eufaula, Faula, Joiner, Navasan, Padina, Patilo, Tadina, and Tonkavar.

Parent material(1) Alluvium-sandstone and shale
(2) Residuum-sandstoneSurface texture(1) Loamy fine sand
(2) Fine sandFamily particle size(1) SandyDrainage classModerately well drained to somewhat excessively drainedPermeability classRapid to very rapidSoil depth183–203 cm

Table 5. Representative soil features

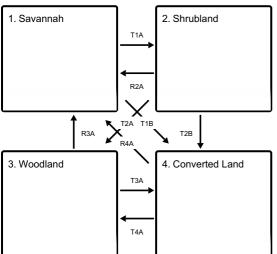
| Surface fragment cover <=3" | 0% |
|--|---------------|
| Surface fragment cover >3" | 0% |
| Available water capacity (0-101.6cm) | 5.08–10.16 cm |
| Calcium carbonate equivalent (0-101.6cm) | 0% |
| Electrical conductivity (0-101.6cm) | 0–2 mmhos/cm |
| Sodium adsorption ratio (0-101.6cm) | 0 |
| Soil reaction (1:1 water) (0-101.6cm) | 5.6–7.3 |
| Subsurface fragment volume <=3" (Depth not specified) | 0–3% |
| Subsurface fragment volume >3" (Depth not specified) | 0–2% |

Ecological dynamics

The Deep Sand site evolved and was maintained by the grazing and herding effects of native wild large ungulates, periodic fires, and climatic fluctuations. Conversion of this site to cropland (watermelons, peanuts, etc.) and the subsequent abandonment of cropping removed the natural native vegetation, organic matter and fertility, and allowed woody species to dominate the site. Continuous grazing by confined domestic livestock and the suppression of fire on non-cropland sites removes little bluestem (*Schizachyrium scoparium*), Indiangrass (Sorghastrum spp.), and preferred forbs like tephrosia (Tephrosia spp.) and prairie clover (Dalea spp.). Less productive perennial and annual grasses and forbs will replace these plants. Years of continuous grazing generally lead to periods of prolonged rest for recovery of the perennial herbaceous plant component. These prolonged rest periods with no fire or brush management lead toward a community dominated by woody species such as winged elm (*Ulmus alata*), yaupon (*Ilex vomitoria*), post oak (*Quercus stellata*), and blackjack oak (*Quercus marilandica*).

State and transition model

Ecosystem states



- T1A Heavy continuous grazing, no brush management, abandonment
- T1B Brush management, crop cultivation, pasture planting
- R2A Brush management, prescribed grazing, prescribed burning
- T2A Heavy continuous grazing, no brush management, abandonment
- T2B Brush management, crop cultivation, pasture planting
- R3A Brush management, range planting, prescribed grazing

- T3A Brush management, crop cultivation, pasture planting
- R4A Range planting, prescribed grazing, prescribed burning
- T4A Heavy continuous grazing, no brush management, abandonment

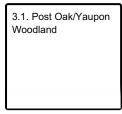
State 1 submodel, plant communities

1.1. Tallgrass/Oak Savannah

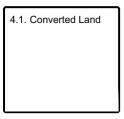
State 2 submodel, plant communities

2.1. Oak Scrub/Shrubland Community

State 3 submodel, plant communities



State 4 submodel, plant communities



State 1 Savannah

One community exists in the Savannah State, the 1.1 Tallgrass/Oak Savannah Community. The State is dominated by warm season perennial grasses and the overstory canopy cover is less than 25 percent.

Community 1.1 Tallgrass/Oak Savannah



The characteristic plant community of this site is the reference plant community. This site is an open savannah of bluejack oak (*Quercus incana*), blackjack oak (*Quercus marilandica*), and post oak (*Quercus stellata*) trees that shade up to 25 percent of the ground. The dominant understory shrubs include yaupon (*llex vomitoria*), hawthorn (Crataegus spp.), and American beautyberry (*Callicarpa americana*). The herbaceous plant community of tall and midgrasses is dominated by little bluestem (*Schizachyrium scoparium*) which makes up 50 to 65 percent of the total annual production. Sand lovegrass (*Eragrostis trichodes*), Indiangrass (*Sorghastrum nutans*), switchgrass (*Panicum virgatum*), and purpletop tridens (*Tridens flavus*) occur less frequently and in smaller amounts. Grazing prescriptions that permit acceptable grazing periods and allow adequate rest periods along with prescribed fire every five to seven years are important in the maintenance of the reference plant community and the savannah landscape structure. Continuous overgrazing or over rest and the absence of fire tend to allow a vegetative composition shift towards woody species. Without corrective measures, this shift will continue to the Shrubland State.

Table 6. Annual production by plant type

| Plant Type | Low (Kg/Hectare) | Representative Value (Kg/Hectare) | High (Kg/Hectare) |
|-----------------|---------------------|--------------------------------------|----------------------|
| Grass/Grasslike | 2242 | 2690 | 3138 |
| Tree | 280 | 336 | 392 |
| Shrub/Vine | 140 | 168 | 196 |
| Forb | 140 | 168 | 196 |
| Total | 2802 | 3362 | 3922 |

State 2 Shrubland

One community exists in the Shrubland State, the 2.1 Oak Scrub/Shrubland Community. The herbaceous production is not as great compared to the Savannah State, and overstory canopy has increased between 25 and 50 percent.

Community 2.1 Oak Scrub/Shrubland Community



This plant community is a transitional community between the Savannah and Woodland States. It develops in the absence of fire or mechanical or chemical brush management treatments. It is usually the result of abandonment following either cropping or yearly continuous grazing. Trees and shrubs begin to encroach onto introduced pastureland or replace the grassland component of the savannah community. In addition to the naturally occurring oaks, other woody species such as eastern persimmon (Diospyros virginiana), winged elm, and eastern red cedar (Juniperus virginiana) increase in density and canopy coverage (25 to 50 percent). Remnants of little bluestem and Indiangrass may still occur but the herbaceous component of the community becomes dominated by lesser producing grasses and forbs. Initially, species such as brownseed paspalum (Paspalum plicatulum), tall dropseed (Sporobolus compositus), and fall witchgrass (Digitaria cognata) replace the taller grasses. As the site continues to transition, the plants which increase or invade on the site include sandbur (Cenchrus spp.), red lovegrass (Eragrostis secundiflora), Yankeeweed (Eupatorium compositifolium), bullnettle (Cnidoscolus texanus), croton (Croton spp.), snake cotton (Froelichia spp.), prickly pear (Opuntia spp.), queen's delight (Stillingia texana), beebalm (Monarda spp.), and baccharis (Baccharis spp.). Prescribed burning on a three to five year interval in conjunction with prescribed grazing may be a viable option for returning this community to the Savannah State provided the woody canopy cover is less than 50 percent and adequate herbaceous fine fuel still exists. When this threshold is exceeded, mechanical or chemical brush control becomes necessary to move back towards the reference community.

| Plant Type | Low (Kg/Hectare) | Representative Value (Kg/Hectare) | High (Kg/Hectare) |
|-----------------|---------------------|--------------------------------------|----------------------|
| Grass/Grasslike | 1261 | 1513 | 1765 |
| Tree | 841 | 1009 | 1177 |
| Shrub/Vine | 560 | 673 | 785 |
| Forb | 140 | 168 | 196 |
| Total | 2802 | 3363 | 3923 |

Table 7. Annual production by plant type

State 3 Woodland

One community exists in the Woodland State, the Post Oak/Yaupon Woodland Community. The site is characterized by little herbaceous production. The overstory canopy is over 50 percent and shrubs also limit light to the surface.

Community 3.1 Post Oak/Yaupon Woodland



This plant community is a closed overstory (50 to 80 percent) woodland dominated by bluejack oak (*Quercus incana*), blackjack oak (*Quercus marilandica*), and post oak (*Quercus stellata*). Yaupon is the dominant understory shrub. Woody vines also occur and include greenbriar (Smilax spp.) and grape (Vitis spp.). A herbaceous understory is almost nonexistent but shade tolerant species such as longleaf woodoats (*Chasmanthium sessiliflorum*) and cedar sedge (*Carex planostachys*) may occur in small amounts. Prescribed burning in conjunction with prescribed grazing may be used to convert this site back to the Savannah State but generally takes many consecutive years of burning due to light fine fuel loads comprised mainly of hardwood tree leaves. Chemical brush control on a large scale is usually not a treatment option on this site due to the resistance of yaupon to broadcast herbicide applications. Individual plant treatment with herbicides on small acreage is a viable option. Mechanical treatments for reducing woody plant canopies and densities is an option, but the low water holding capacity and low fertility of this site makes re-establishment of herbaceous species by seeding very difficult.

Table 8. Annual production by plant type

| Plant Type | Low (Kg/Hectare) | Representative Value (Kg/Hectare) | High (Kg/Hectare) |
|-----------------|---------------------|--------------------------------------|----------------------|
| Tree | 1261 | 1513 | 1765 |
| Shrub/Vine | 981 | 1177 | 1373 |
| Grass/Grasslike | 420 | 504 | 588 |
| Forb | 140 | 168 | 196 |
| Total | 2802 | 3362 | 3922 |

State 4 Converted Land

The Converted Land State contains one community, the 4.1 Converted Land Community. The state is characterized by the land manager farming crops or planted grasses.

Community 4.1 Converted Land



Conversion of this site to cropland occurred from the middle 1800's to the early 1900's. Some remains in cropland today, typically cotton (Gossypium spp.), corn (*Zea mays*), sorghum (Sorghum spp.), and soybeans (*Glycine max*). Specifically, this site is used for watermelons, peas, sweet potatoes, and peanuts. Ditching, land leveling, and levee construction has significantly changed the topography and hydrology on many acres of this site. While restoration of this site to a semblance of the reference plant community is possible with seeding and prescribed grazing, complete restoration of the reference community in a reasonable time is very unlikely. Following crop production, this site is often planted to native or introduced grasses and legumes for livestock grazing or hay production. Typical species planted include improved Bermudagrass varieties, bahiagrass, switchgrass, dallisgrass, eastern gamagrass, annual ryegrass (Lolium multiflorum), and white clover. Many of the introduced species (bahiagrass, Bermudagrass, and dallisgrass) are invasive-moving by wind, water, and animals. Once established, they are extremely difficult to remove and will hinder the reestablishment of native species. The establishment and maintenance of these species requires cultivation, fertilization, weed control, and prescribed grazing management.

Transition T1A State 1 to 2

The Savannah State will transition to the Shrubland State when continued heavy grazing pressure, no brush management, and/or field abandonment continues. The transition is evident when woody species canopy cover exceeds 25 percent and grasses shift composition to more shade-tolerant species.

Transition T1B State 1 to 4

The transition to the Converted State occurs when the site is plowed for planting crops or pasture. The driver for the transition is the land manager's decision to farm the site.

Restoration pathway R2A State 2 to 1

Restoration back to the Savannah State requires brush management, prescribed grazing and/or prescribed fire. Mechanical or chemical controls can be used to remove the woody overstory species and shrubs. Prescribed grazing may require destocking and/or deferment.

Transition T2A State 2 to 3

The Shrubland State will transition to the Woodland State when continued heavy grazing pressure, no brush management, and/or field abandonment continues. The transition is evident when woody species canopy cover exceeds 50 percent and grasses shift composition to more shade-tolerant species.

Transition T2B State 2 to 4 The transition to the Converted State occurs when the site is plowed for planting crops or pasture. The driver for the transition is the land manager's decision to farm the site.

Restoration pathway R3A State 3 to 1

Restoration back to the Savannah State requires substantial energy inputs. Brush management and prescribed grazing will be need to shift the community back to the reference state. Mechanical or chemical controls can be used to remove the woody overstory species back below 25 percent. Prescribed grazing may require destocking and/or deferment to manage the understory grasses back to those found in the reference community.

Transition T3A State 3 to 4

The transition to the Converted State occurs when the site is plowed for planting crops or pasture. The driver for the transition is the land manager's decision to farm the site.

Restoration pathway R4A State 4 to 1

The restoration to State 1 can occur when the land manager ceases agronomic practices. Range planting of native species found in the reference community will be required to bring back a similar community as the State 1 plant composition. Proper grazing and brush management will be required to ensure success.

Transition T4A State 4 to 3

The Converted Land State will transition to the Woodland State when continued heavy grazing pressure, no brush management, and/or field abandonment continues. The transition is evident when woody species canopy cover exceeds 50 percent and grasses shift composition to more shade-tolerant species.

Additional community tables

Table 9. Community 1.1 plant community composition

| Group | Common Name | Symbol | Scientific Name | Annual Production (Kg/Hectare) | Foliar Cover (%) |
|-------|-----------------------|--------|-------------------------|--------------------------------|------------------|
| Grass | /Grasslike | 8 | | | |
| 1 | Tallgrasses | | | 1401–1961 | |
| | little bluestem | SCSC | Schizachyrium scoparium | 560–1345 | _ |
| | Indiangrass | SONU2 | Sorghastrum nutans | 560–1345 | _ |
| 2 | Tall/Midgrasses | | | 448–588 | |
| | sand lovegrass | ERTR3 | Eragrostis trichodes | 84–224 | _ |
| | switchgrass | PAVI2 | Panicum virgatum | 84–224 | _ |
| | slender Indiangrass | SOEL3 | Sorghastrum elliottii | 84–224 | _ |
| | purpletop tridens | TRFL2 | Tridens flavus | 84–224 | _ |
| 3 | Shortgrasses | | | 258–392 | |
| | Hall's panicgrass | PAHA | Panicum hallii | 112–280 | _ |
| | sand dropseed | SPCR | Sporobolus cryptandrus | 112–280 | _ |
| 4 | Midgrasses | | | 135–196 | |
| | splitbeard bluestem | ANTE2 | Andropogon ternarius | 28–140 | _ |
| | woollysheath threeawn | ARLA6 | Aristida lanosa | 28–140 | _ |
| | purple lovegrass | ERSP | Eragrostis spectabilis | 28–140 | _ |
| Forb | 1 | | | 1 | |

| | [| | | | |
|------|----------------------|-------|----------------------------|----------|---|
| 5 | Forbs | | | 112–140 | |
| | partridge pea | CHFA2 | Chamaecrista fasciculata | 0–45 | _ |
| | Virginia dayflower | COVI3 | Commelina virginica | 0–45 | _ |
| | ticktrefoil | DESMO | Desmodium | 0–45 | - |
| | lespedeza | LESPE | Lespedeza | 0–45 | - |
| | prairie snoutbean | RHLA5 | Rhynchosia latifolia | 0–45 | - |
| | fuzzybean | STROP | Strophostyles | 0–45 | - |
| | Virginia tephrosia | TEVI | Tephrosia virginiana | 0–45 | - |
| | prairie spiderwort | TROC | Tradescantia occidentalis | 0–45 | _ |
| 6 | Forbs | | • | 28–56 | |
| | Cuman ragweed | AMPS | Ambrosia psilostachya | 0–22 | _ |
| | Texas bullnettle | CNTE | Cnidoscolus texanus | 0–22 | _ |
| | croton | CROTO | Croton | 0–22 | - |
| | yankeeweed | EUCO7 | Eupatorium compositifolium | 0–22 | _ |
| | plains snakecotton | FRFL | Froelichia floridana | 0–22 | _ |
| Shru | b/Vine | | | | |
| 7 | Shrubs/Vines | | | 140–196 | |
| | American beautyberry | CAAM2 | Callicarpa americana | 0–45 | _ |
| | parsley hawthorn | CRMA5 | Crataegus marshallii | 0–45 | - |
| | yaupon | ILVO | llex vomitoria | 0–45 | _ |
| | Oklahoma plum | PRGR | Prunus gracilis | 0–45 | _ |
| | southern dewberry | RUTR | Rubus trivialis | 0–45 | _ |
| | cat greenbrier | SMGL | Smilax glauca | 0–45 | _ |
| | muscadine | VIRO3 | Vitis rotundifolia | 0–45 | - |
| Tree | - | | | <u> </u> | |
| 8 | Trees | | | 280–392 | |
| | bluejack oak | QUIN | Quercus incana | 84–224 | _ |
| | blackjack oak | QUMA3 | Quercus marilandica | 84–224 | - |
| | post oak | QUST | Quercus stellata | 84–224 | _ |

Animal community

The historic savannah provided habitat to bison, deer, turkey, migratory birds and large predators such as wolves, coyotes, mountain lions, and black bear. White-tailed deer, turkey, coyotes, bobcats, and resident and migratory birds find suitable habitat in these savannahs today. Domestic livestock and exotic ungulates are the dominant grazers and browsers of this site. As the savannah transitions through the various vegetative states towards woodlands, the quality of the habitat may improve for some species and decline for others. Management must be applied to maintain a vegetative state in optimum habitat quality for the desired animal species.

Hydrological functions

Peak rainfall periods occur in May and June from frontal passage thunderstorms and in September and October from tropical systems as well as frontal passages. Rainfall amounts may be high (three to five inches per event) and events may be intense. The site is subject to erosion where adequate herbaceous cover is not maintained and on heavy use areas such as roads and livestock trails. Gullies following livestock trails to water are common on this site where continuous grazing is practiced and adequate herbaceous cover is not maintained. Extended periods (60 days) of little to no rainfall during the growing season are common. The hydrology of this site may be manipulated through management to yield higher runoff volumes or greater infiltration to groundwater. Management for less

herbaceous cover will favor higher surface runoff while dense herbaceous cover and litter will favor ground water recharge. Potential pollution from sediment, pesticides, and both organic and inorganic fertilizers should always be considered when managing for higher volumes of surface runoff.

Recreational uses

Hunting, camping, bird watching, equestrian are common activities.

Wood products

Post oak and blackjack oak are used for firewood. Yaupon is used for landscaping.

Other products

Fruit from dewberries, grapes, and plums are harvested.

Inventory data references

These site descriptions were developed as part a Provisional Ecological Site project using historic soil survey manuscripts, available site descriptions, and low intensity field traverse sampling. Future work to validate the information is needed. This will include field activities to collect low, medium, and high-intensity sampling, soil correlations, and analysis of that data. A final field review, peer review, quality control, and quality assurance review of the will be needed to produce the final document.

Other references

1. Archer, S. 1994. Woody plant encroachment into southwestern grasslands and savannas: rates, patterns and proximate causes. In: Ecological implications of livestock herbivory in the West, pp. 13-68. Edited by M. Vavra, W. Laycock, R. Pieper. Society for Range Management Publication, Denver, CO.

2. Archer, S. and F.E. Smeins. 1991. Ecosystem-level Processes. Chapter 5 in: Grazing Management: An Ecological Perspective. Edited by R.K. Heitschmidt and J.W. Stuth. Timber Press, Portland, OR.

3. Bestelmeyer, B.T., J.R. Brown, K.M. Havstad, R. Alexander, G. Chavez, and J.E. Herrick. 2003. Development and use of state-and-transition models for rangelands. J. Range Manage. 56(2): 114-126.

4. Brown, J.R. and S. Archer. 1999. Shrub invasion of grassland: recruitment is continuous and not regulated by herbaceous biomass or density. Ecology 80(7): 2385-2396.

5. Foster, J.H. 1917. Pre-settlement fire frequency regions of the United States: a first approximation. Tall Timbers Fire Ecology Conference Proceedings No. 20.

6. Gould, F.W. 1975. The Grasses of Texas. Texas A&M University Press, College Station, TX. 653p.

7. Hamilton, W. and D. Ueckert. 2005. Rangeland Woody Plant Control: Past, Present, and Future. Chapter 1 in: Brush Management: Past, Present, and Future. pp. 3-16. Texas A&M University Press.

8. Scifres, C.J. and W.T. Hamilton. 1993. Prescribed Burning for Brush Management: The South Texas Example. Texas A&M University Press, College Station, TX. 245 p.

9. Smeins, F., S. Fuhlendorf, and C. Taylor, Jr. 1997. Environmental and Land Use Changes: A Long Term Perspective. Chapter 1 in: Juniper Symposium 1997, pp. 1-21. Texas Agricultural Experiment Station.

10. Stringham, T.K., W.C. Krueger, and P.L. Shaver. 2001. State and transition modeling: and ecological process approach. J. Range Manage. 56(2):106-113.

11. Texas Agriculture Experiment Station. 2007. Benny Simpson's Texas Native Trees (http://aggie-horticulture.tamu.edu/ornamentals/natives/).

12. Texas A&M Research and Extension Center. 2000. Native Plants of South Texas (http://uvalde.tamu.edu/herbarium/index.html).

13. Thurow, T.L. 1991. Hydrology and Erosion. Chapter 6 in: Grazing Management: An Ecological Perspective. Edited by R.K. Heitschmidt and J.W. Stuth. Timber Press, Portland, OR.

14. USDA/NRCS Soil Survey Manuals counties within MLRA 87A.

15. USDA, NRCS. 1997. National Range and Pasture Handbook.

16. USDA, NRCS. 2007. The PLANTS Database (http://plants.usda.gov). National Plant Data Center, Baton Rouge, LA 70874-4490 USA.

17. Vines, R.A. 1984. Trees of Central Texas. University of Texas Press, Austin, TX.

18. Vines, R.A. 1977. Trees of Eastern Texas. University of Texas Press, Austin, TX. 538 p.

19. Wright, H.A. and A.W. Bailey. 1982. Fire Ecology: United States and Southern Canada. John Wiley & Sons, Inc.

Contributors

Mike Stellbaur Tyson Hart

Approval

Bryan Christensen, 9/21/2023

Rangeland health reference sheet

Interpreting Indicators of Rangeland Health is a qualitative assessment protocol used to determine ecosystem condition based on benchmark characteristics described in the Reference Sheet. A suite of 17 (or more) indicators are typically considered in an assessment. The ecological site(s) representative of an assessment location must be known prior to applying the protocol and must be verified based on soils and climate. Current plant community cannot be used to identify the ecological site.

| Author(s)/participant(s) | Mike Stellbauer, David Polk, Bill Deauman |
|---|---|
| Contact for lead author | Mike Stellbauer, Zone RMS, NRCS, Bryan, Texas |
| Date | 06/08/2004 |
| Approved by | Bryan Christensen |
| Approval date | |
| Composition (Indicators 10 and 12) based on | Annual Production |

Indicators

- 1. Number and extent of rills: None.
- 2. Presence of water flow patterns: Water flow patterns are uncommon for this site.
- 3. Number and height of erosional pedestals or terracettes: Pedestals or terracettes are uncommon for this site when occupied by the reference community.
- 4. Bare ground from Ecological Site Description or other studies (rock, litter, lichen, moss, plant canopy are not bare ground): Expect no more than 30 percent bare ground distributed in small patches.
- 5. Number of gullies and erosion associated with gullies: No gullies should be present.
- 6. Extent of wind scoured, blowouts and/or depositional areas: None.

7. Amount of litter movement (describe size and distance expected to travel): This site has highly permeable soils

with high infiltration rates. Only small sized litter will move short distances with intense storms.

- 8. Soil surface (top few mm) resistance to erosion (stability values are averages most sites will show a range of values): Soil surface is resistant to erosion. Stability class range is expected to be 2 to 3.
- 9. Soil surface structure and SOM content (include type of structure and A-horizon color and thickness): Soil surface is 0 to 60 inches thick with colors from pale brown fine sand to dark brown loamy fine sand and generally single grain loose structures. SOM is approximately 0.5 to 1.0 percent.
- Effect of community phase composition (relative proportion of different functional groups) and spatial distribution on infiltration and runoff: The savannah of trees, shrubs, vines, grasses, and forbs, along with adequate litter and little bare ground, provides for maximum infiltration and little runoff under normal rainfall events.
- 11. Presence and thickness of compaction layer (usually none; describe soil profile features which may be mistaken for compaction on this site): None.
- 12. Functional/Structural Groups (list in order of descending dominance by above-ground annual-production or live foliar cover using symbols: >>, >, = to indicate much greater than, greater than, and equal to):

Dominant: Warm-season tallgrasses >>

Sub-dominant: Warm-season midgrasses >

Other: Trees > Shrubs/Vines > Forbs

Additional:

- 13. Amount of plant mortality and decadence (include which functional groups are expected to show mortality or decadence): There should be little mortality or decadence for any functional group.
- 14. Average percent litter cover (%) and depth (in): Litter is primarily herbaceous.
- 15. Expected annual annual-production (this is TOTAL above-ground annual-production, not just forage annualproduction): 2,500 pounds per acre for below average moisture years to 3,500 pounds per acre for above average moisture years.
- 16. Potential invasive (including noxious) species (native and non-native). List species which BOTH characterize degraded states and have the potential to become a dominant or co-dominant species on the ecological site if their future establishment and growth is not actively controlled by management interventions. Species that become dominant for only one to several years (e.g., short-term response to drought or wildfire) are not invasive plants. Note that unlike other indicators, we are describing what is NOT expected in the reference state

for the ecological site: Potential invasive species include bahiagrass, common Bermudagrass, post oak, yaupon, and elm.

17. **Perennial plant reproductive capability:** All perennial plants should be capable of reproducing, except for periods of prolonged drought conditions, heavy natural herbivory or intense wildfires.